

Environmental Imaging Solutions

Digital Aerial Wildlife Survey of BOEM Lease Area OCS-A 520 Monthly Report: October 2020 Equinor Wind US

APEM Ref: P00004197

Issued March 2021

Abigail Goulding, Simon Warford, Julia Robinson Willmott, Laura Jervis

Client:	Scott Lundin, Dave Phillips
Address:	Equinor Wind US 1 Lincoln Street Boston Massachusetts 02111
Project reference:	P00004197
Date of issue:	March 2021
Project Director:	Stuart Clough
Project Manager:	Laura Jervis
Key Contributors:	Abigail Goulding, Simon Warford, Julia Robinson-Willmott (Normandeau Associates)

APEM, Inc. 2603 NW 13th Street #402 Gainesville Florida FL 32609

Tel: (352) 559-9155

Document number of the corporation: P15000019267

Normandeau-APEM (2020). Digital Aerial Wildlife Surveys of BOEM Lease Area OCS-A 520: October 2020. Scientific Monthly Report P00004197-15. Equinor Wind US, 03/18/2021, v1.1 Final, 8 pp.

Revision and Amendment Register

Version Number	Date	Section(s)	Page(s)	Summary of Changes	Approved by
1.0	01/12/2021	All	All	Creation	AG
1.1	01/13/2021	All	All	Internal Review	LJ
1.2 Final	03/18/2021	All	All	Final	LJ

Contents

1.	Executive Summary1			
2.	Intro	oduc	tion	2
3.	Sum	nmar	y of Survey	2
4.	Abu	ndar	nce and Distribution	3
4.	.1	Spec	cies Abundance	3
4.	.2	Spat	ial Distribution	4
5.	Ship	ping	J Observations	6
Арр	endix	(I	Species List	7
Арр	endix	< II	Example 'Snags' from the Survey	8

List of Figures

Figure 1	October Survey Design of Lease Area OCS-A 0520 plus 2 km / 4 km buffer .3
•	Distribution of all records from the October 2020 survey of Lease Area OCS- s 2 km / 4 km irregular buffer

List of Tables

Table 1Total number of individuals of birds recorded during the October 2020survey of the Lease Area OCS-A 0520 WEA plus 2 km / 4 km irregular buffer3

1. Executive Summary

- A digital aerial wildlife survey of the Bureau of Ocean Energy Management (BOEM) Lease Area Outer Continental Shelf – Atlantic (OCS-A) 0520, off the Massachusetts coast was conducted on October 14th, 2020 using APEM Inc.'s high-resolution camera system to capture digital still imagery.
- Images collected have been analyzed by APEM Inc. (hereafter referred to as APEM) and quality assured by Normandeau Associates (hereafter referred to as Normandeau). Raw counts of all species and incidental observations recorded during the October 2020 survey are presented here.
- A total of 62 birds were recorded in the survey area during the October survey. The most abundant group recorded was passerines (n=21), followed by gulls (n=19), shearwaters (n=16), scoters (n=3), gannets (n=2) and terns (n=1).
 - A total of 51 birds (82%) were recorded in flight during the survey. These consisted of unidentified passerine species (n=21), great shearwater (n=6), Cory's shearwater (n=6), herring gull (n=5), great black-backed gull (n=3), unidentified scoter species (n=3), northern gannets (n=2), lesser black-backed gull (n=1), unidentified large gull species (n=1), unidentified large shearwater species (n=1), unidentified shearwater species (n=1) and 'commic' / Forster's tern (n=1). There were 11 birds (18%) recorded as sitting.
 - A total of six marine mammals consisting of common dolphin (n=4) and unidentified dolphin species (n=2) were recorded.
 - A total of 10 large bony fish consisting of ocean sunfish (n=8), unidentified sunfish species (n=1) and unidentified tuna species (n=1) were recorded.
 - A total of two sharks, consisting of white shark (n=1), and unidentified shark species (n=1) were recorded.
 - No turtles or rays were recorded.
- No Listed species (Federally Listed as Threatened or Endangered, Massachusetts State Listed as Threatened or Endangered) were recoded.



2. Introduction

APEM and Normandeau were contracted by Equinor Wind US to provide a full year of digital aerial wildlife surveys of the Massachusetts Lease Area OCS-A 0520. Surveys will be carried out on a monthly basis from December 2019 through November 2020, except for April, May, August, and September, when two surveys per month shall be carried out in order to coincide with potential use of the area by roseate tern (*Sterna dougallii*).

The aims and objectives of the work are to assess the abundance and distribution of birds, marine mammals, sharks, rays, and turtles present in the Lease Area OCS-A 0520 over the course of a full year. The surveys will provide the baseline information required for conducting impact assessments and are consistent with the survey guidelines for providing avian, marine mammal, and sea turtle information for renewable energy development on the OCS (BOEM 2017 and 2019).

The Survey Area referred to herein is comprised of the Lease Area OCS-A 0520, plus a 2 km (*c*. 1 NM) buffer surrounding it with an approximately 4 km (*c*. 2 NM) buffer towards the northeast end.

Images were captured using a grid-based survey design with a 1.5 cm ground sampling distance (GSD). Images were analyzed by APEM and quality assurance was undertaken by Normandeau. This report describes the results of the October 2020 surveys.

3. Summary of Survey

The survey was undertaken on October 14th, 2020 from 18:25 to 20:26 (UTC). Data collected were 1.5 cm GSD digital still images using a GPS-linked bespoke flight management system to ensure the tracks were flown with a high degree of accuracy.

The digital aerial survey captured images along nine lines spaced approximately 1.9 km across-track and 0.5 km along-track between image nodes within the survey area (**Figure 1**). Coverage of images analyzed was calculated to be approximately 10% of the survey area.

On October 14th, 2020, the cloud cover was recorded as 0-5% (clear), visibility was greater than 10 km (6.2 miles), and no precipitation was recorded. Wind speed was recorded as 15 knots from a north-westerly direction. The outside air temperature at the survey altitude was recorded as 54-56°F. The sea state was 4 (moderate), and the water turbidity was 2 (moderately turbid).

No health and safety issues were reported during the survey.

APEM analyzed the images to enumerate birds to species level, and to enumerate any other non-avian marine fauna. Normandeau provided quality assurance (QA) of the data to check for missed animals in 10% of images recorded as empty, and quality assured 20% of the bird species identification undertaken by APEM (and 100% of Listed species). Normandeau also identified 100% of the species of non-avian marine fauna including marine mammals, turtles, sharks, and rays. Birds and marine fauna identified from the images were 'snagged' (i.e. located within the images) and categorized to species when possible, otherwise to the species grouping.

Data reported are raw counts of animals that have not yet been subject to extrapolation for population estimates. Design-based population estimates will be provided in the annual report.

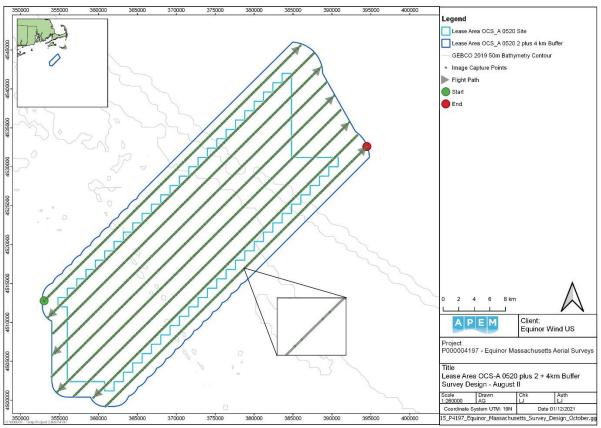


Figure 1 October Survey Design of Lease Area OCS-A 0520 plus 2 km / 4 km buffer

4. Abundance and Distribution

4.1 Species Abundance

The numbers of marine wildlife species recorded during the October 2020 survey are presented in **Table 1** to **Table 2**. Species scientific names are provided in Appendix I. Example images of individuals recorded during the surveys are provided in Appendix II.

Table 1Total number of individuals of birds recorded during the October 2020 survey of
the Lease Area OCS-A 0520 WEA plus 2 km / 4 km irregular buffer

Group	Species	Flying	Sitting	Total
Duck	Scoter sp unidentified	3	0	3
	Cory's Shearwater	6	0	6
Shearwater	Great Shearwater	6	2	8
Snearwater	Large Shearwater sp. – unidentified	1	0	1
	Shearwater sp unidentified	1	0	1
Gannet	Northern Gannet	2	0	2
	Small Gull sp unidentified	0	1	1
Gull	Great Black-backed Gull	3	1	4
	Herring Gull	5	7	12
	Lesser Black-backed Gull	1	0	1



Group	Species	Flying	Sitting	Total
	Large Gull sp. – unidentified	1	0	1
Tern	'Commic' / Forster's Tern	1	0	1
Passerine	Passerine sp unidentified	21	0	21
Total Birds		51	11	<u>62</u>

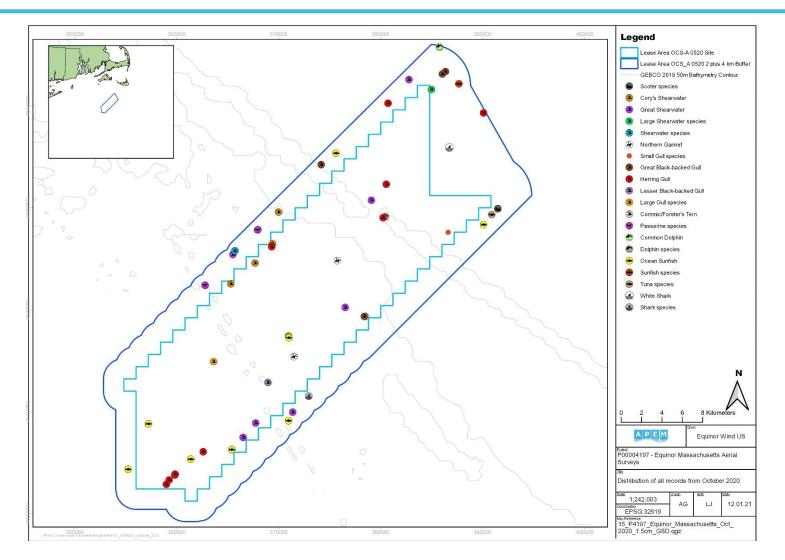
Table 2Total number of individuals of other fauna recorded during the October 2020
survey of the Lease Area OCS-A 0520 WEA plus 2 km / 4 km irregular buffer

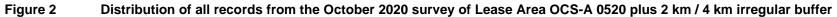
Group	Species	Submerged	Surfacing	Total
Marina Mammal	Common Dolphin	4	0	4
Marine Mammal	Dolphin sp unidentified	2	0	2
	Ocean Sunfish	8	0	8
Large Bony Fish	Sunfish sp unidentified	1	0	1
	Tuna sp unidentified	1	0	1
Charle	White Shark	1	0	1
Shark	Shark sp. – unidentified	1	0	1
Total		18	0	<u>18</u>

4.2 Spatial Distribution

Figure 2 shows the location of all species recorded throughout the Survey Area during the October 2020 survey.







Note: Individuals may appear to overlap if they are in close proximity to each other.



5. Shipping Observations

No vessels were recorded in the imagery or from the aircraft in the October 2020 survey.



Common Name	Scientific Name	Family	Class
Cory's Shearwater	Calonectris borealis	Procellariidae	Aves
Great Shearwater	Ardenna gravis	Procellariidae	Aves
Northern Gannet	Morus bassanus	Sulidae	Aves
Great Black-backed Gull	Larus marinus	Laridae	Aves
Herring Gull	Larus smithsonianus	Laridae	Aves
Lesser Black-backed Gull	Larus fuscus	Laridae	Aves
Common Tern	Sterna hirundo	Laridae	Aves
Arctic Tern	Sterna paradisaea	Laridae	Aves
Forster's Tern	Sterna forsteri	Laridae	Aves
Common Dolphin	Delphinus delphis	Delphinidae	Mammalia
Ocean Sunfish	Mola mola	Molidae	Actinopterygii
White Shark	Carcharodon carcharias	Lamnidae	Chondrichthyes


Appendix I Species List





Appendix II Example 'Snags' from the Survey


a. Cory's Shearwater



c. Northern Gannet



e. Common Dolphin



b. Great Black-backed Gull



d. Herring Gull

f. Ocean Sunfish

